

Property ID

9/27/2022, 9:44:02 AM


High Resolution 30cm Imagery World Imagery

Citations

High Resolution 60cm Imagery

Low Resolution 15m Imagery

60cm Resolution Metadata



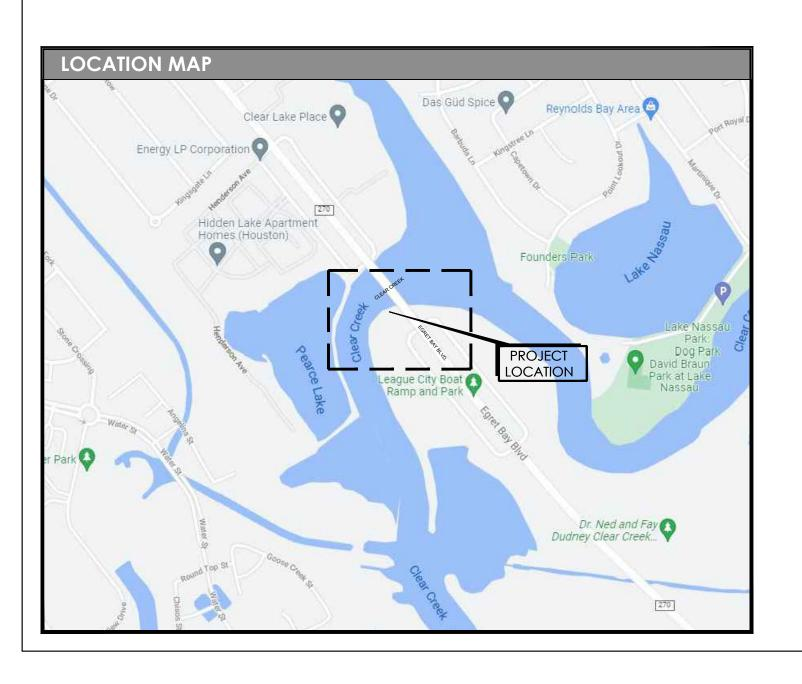
Maxar, Microsoft, Esri Community Maps Contributors, City of Houston, Brazoria County, HPB, Texas Parks & Wildlife, © OpenStreetMap, Microsoft, CONANP, Esri, HERE, Garmin, Foursquare, SafeGraph, GeoTechnologies, Inc, METI/NASA,

The City of League City 300 WEST WALKER STREET, LEAGUE CITY TEXAS 77573

FM270 PUBLIC BOAT RAMP RENOVATION

JANUARY, 2023 CIP/PROJECT ID NO. PK 1804 PROJECT BID NO.





REVIEW SIGNATURES
ENGINEERING:
FLOODPLAIN ADMINISTRATOR:
UTILITY LINE N/A
wastewater: N/A
WATER PRODUCTION: N/A
STREET, STORM WATER N/A & TRAFFIC:
FIRE MARSHAL: N/A
CITY ARBORIST:
PLANNING & ZONING:
PARKS: N/A
PROJECT MANAGEMENT: Robert (Bob) W. Duke 02/17/23
The review signatures above for this set of plans in no way

implies approval or acceptance and is purely a reflection of

the City's review process.

CHRISTOPHER SIMS, P.E.
DIRECTOR OF ENGINEERING
CITY OF LEAGUE CITY

The signer of this set of plans has no objection to the design of these plans. Through the review process these plans have been found to be in general compliance with League City's "General Design and Construction Standards" manual and Construction Details. It should be noted that all calculations, measurements and overall line work within these plans should be checked and verified. This approval is good for 1 (one) year from the date of signing as shown. The plans submitted have been prepared, signed and sealed by a professional engineer licensed to practice engineering in the state of Texas, which conveys the engineer's responsibility and accountability. Design Engineer assumes all responsibility for any inconsistencies or imperfections in these plans.

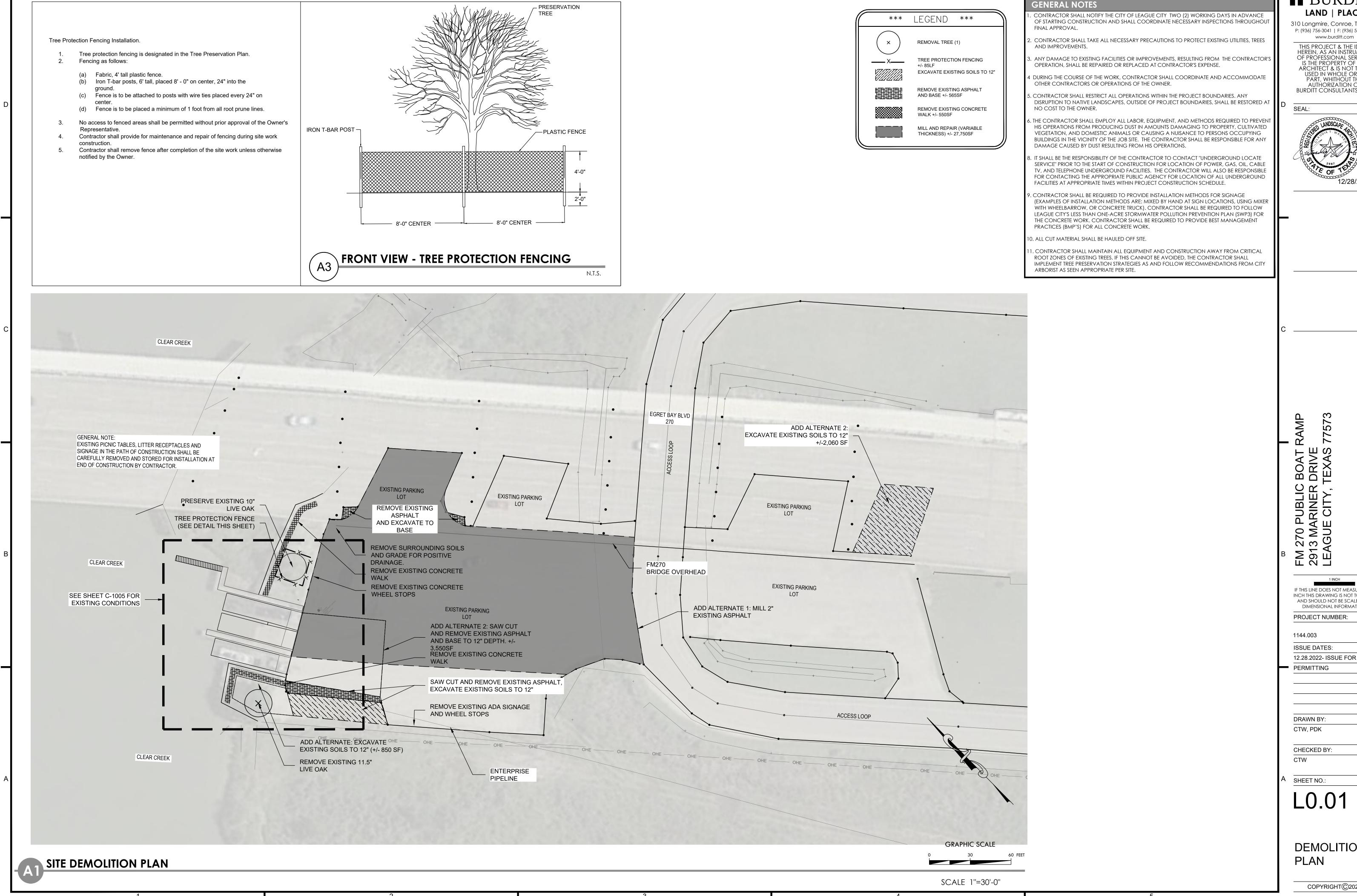
A PRE-CONSTRUCTION MEETING WITH THE CITY OF LEAGUE CITY PMO DEPARTMENT IS REQUIRED AT LEAST 10 WORKING DAYS PRIOR TO ON SITE CONSTRUCTION ACTIVITIES. CALL 281-554-1436 FOR A MEETING DATE AND TIME. A PRE-CONSTRUCTION MEETING FOR THIS PROJECT MAY NOT BE SCHEDULED AND CONSTRUCTION OF THE PROJECT MAY NOT COMMENCE PRIOR TO APPROVAL OF THESE PLANS BY THE CITY ENGINEER AS EVIDENCED BY HIS SIGNATURE.

SHEET INDEX		
SHEET	DESCRIPTION	
CVR	COVER & INDEX SHEET	
L0.01	DEMOLITION PLAN	
LP1.00	SITE PLAN	
LP5.01	GENERAL NOTES & PAVING NOTES	
LP5.02	DETAILS SHEET 1	
LP5.03	DETAILS SHEET 2	
C-1000	COVER SHEET & INDEX	
C-1001	GENERAL NOTES	
C-1002	SWPPP NOTES	
C-1003	SWPPP DETAILS	
C-1004	HYDRAULIC ANALYSIS	
C-1005	EXISTING CONDITION GENERAL LAYOUT	
C-1006	EXISTING CONDITION SECTIONS & DETAILS	
C-1007	IMPROVEMENT GENERAL LAYOUT	
C-1008	SHEETPILE ELEVATION	
C-1009	BULKHEAD TYPICAL SECTIONS	
C-1010	BOAT RAMP & BULKHEAD PROPOSED CONDITION SECTIONS	
C-1011	WALKWAY EXTENSION PLAN	
C-1012	WALKWAY IMPROVEMENTS TYPICAL SECTIONS	
C-1013	WEST BULKHEAD REPAIR AND MISC. DETAILS	
C-1011	MISCELLANEOUS DETAILS	





310 Longmire, Conroe, TX 77304 P: (936) 756-3041 | F: (936) 539-3240 www.burditt.com



BURDITT LAND | PLACE

310 Longmire, Conroe, TX 77304 P: (936) 756-3041 | F: (936) 539-3240

> THIS PROJECT & THE IDEAS HEREIN, AS AN INSTRUMENT OF PROFESSIONAL SERVICE, IS THE PROPERTY OF THE ARCHITECT & IS NOT TO BE USED IN WHOLE OR IN PART, WHITHOUT THE AUTHORIZATION OF BURDITT CONSULTANTS, LLC.



BO/ DRI

IF THIS LINE DOES NOT MEASURE ONE INCH THIS DRAWING IS NOT TO SCALE AND SHOULD NOT BE SCALED FOR DIMENSIONAL INFORMATION.

PROJECT NUMBER:

12.28.2022- ISSUE FOR BID &

PERMITTING

SHEET NO.:

L0.01

DEMOLITION PLAN

COPYRIGHT©2021

