Exhibit B: Additions 2017

Acescapes

Professional property management since 1996

BID

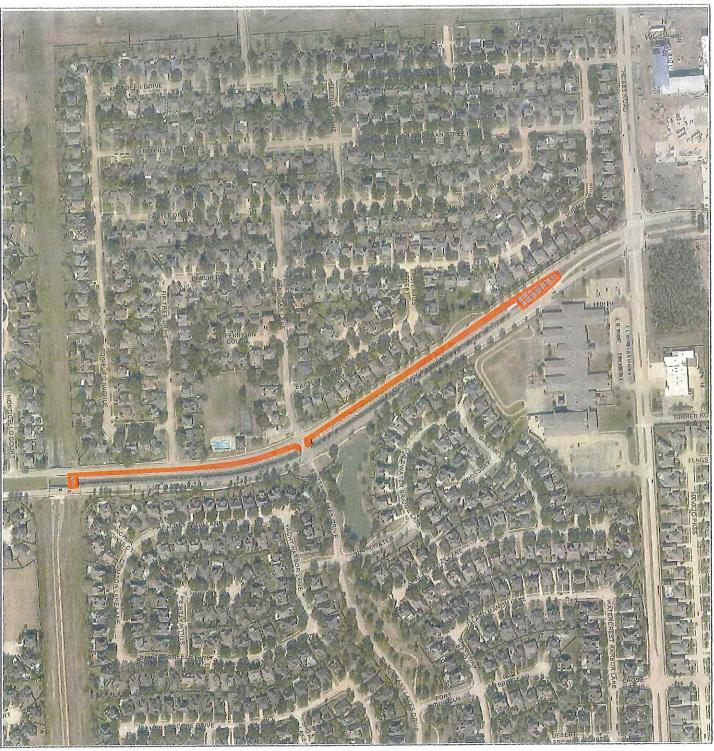
20506 Treetop Ln. Spring, TX. 77388 Phone 281.687.4474 Fax 281.353.1926

DATE: AUGUST 23, 2017

To: City Of League City

1DESCRIPTION		AMOUNT
#137 LCP Northside ditch .75ac		\$65
#138 Bishops Bridge .6ac		\$60
#136 F.M. 2094 bridge .10ac		\$45
#3 Calder WP 2.4ac		\$156
#14 Eastside Elevated .95ac		\$70
#139 270 Robinsons Bridge .21ac		\$50
#140 West Nasa Blvd. 5.74ac		\$350
#134 Main Street building .12ac		\$45
Brookport Dr. Eastside 20' easement only		\$125
	Su	btotal \$ 966 (permowing
	X24 mo	\$125 btotal \$966(permowings - \$23,184
	Control	h.L

Exhibit B-137 (Amended 2017) LCP - Northside of Ditch .75 Acres




Vicinity Map



Prepared: 08/06/2017



Exhibit B-138 (Amended 2017) Bishops Bridge .55 Acres



Vicinity Map



Prepared: 08/18/2017



The City of League City makes no claims to the accuracey of the map. It is intended for demonstrational purposes only.

Exhibit B-134 (Amended 2017) Main St Building .12 Acres



Vicinity Map



Prepared: 08/06/2017



The City of League City makes no claims to the accuracey of the map. It is intended for demonstrational purposes only.

Exhibit B-136 (Amended 2017) FM 2094 Bridge .10 Acres



Vicinity Map



Prepared: 08/06/2017



Exhibit B-3 Calder Water Plant 2.40 Acres



Vicinity Map



Prepared: 06/06/2017



Exhibit B-14 Eastside Elevated Tank .95 Acres



Vicinity Map



Prepared: 06/06/2017



The City of League City makes no claims to the accuracey of the map. It is intended for demonstrational purposes only.

Exhibit B-139 (Amended 2017) FM 270 Robinsons Bridge .21 Acres



Vicinity Map



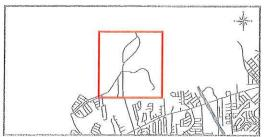
Prepared: 08/18/2017



Exhibit B-140 (Amended 2017) W NASA Blvd 5.74 Acres



Vicinity Map



Prepared: 08/18/2017



The City of League City makes no claims to the accuracey of the map. It is intended for demonstrational purposes only.

